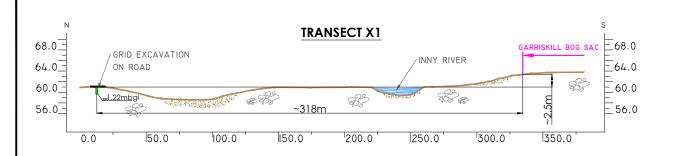
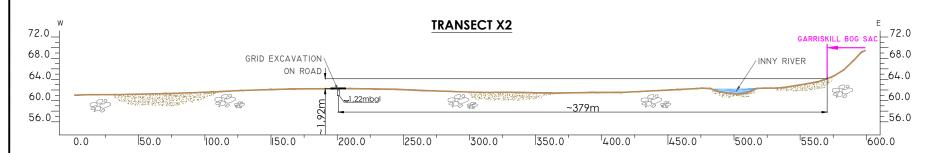


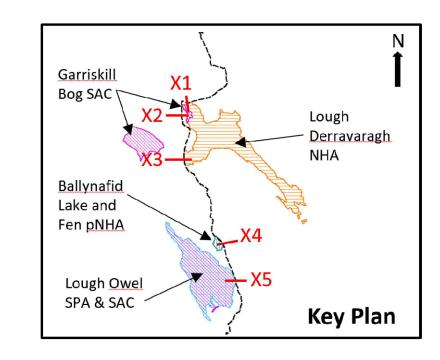


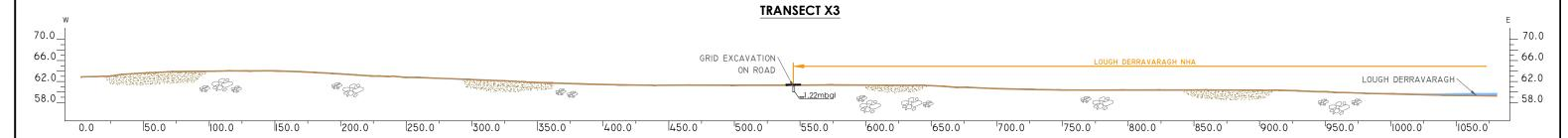
## APPENDIX 9-4

**GRID ROUTE CROSS SECTIONS** 

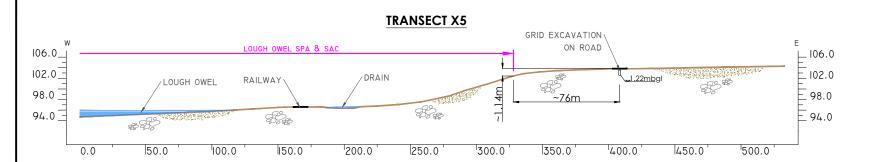








TRANSECT X4 GRID EXCAVATION 102.0\_ BALLYNAFID LAKE AND FEN PNHA 102.0 ON ROAD 98.0 98.0 BALLYNAFID LAKE <u>\_1.22mbg</u>l \*\*\* \*\*\*\* 94.0 94.0 ~37m ₽\$}#\$ 90.0 90.0 50.0 150.0 200.0 250.0 300.0 350.0 400.0 450.0 500.0 100.0 0.0



\*\*PLEASE NOTE HORIZONTAL SCALE ON CROSS SECTIONS IS SHORTENED BY A FACTOR OF 0,5 AND VERTICAL IS EXAGGERATED BY A FACTOR OF 2



EXISTING GROUND LEVEL



Ordnance Survey Ireland Licence No. EN 0044721 © Ordnance Survey Ireland/Government of Ireland

OD: COOLE WE CO. WEST MEAT

Coole wf, Co. West Meath

CROSS-SECTIONS

FIGURE I

 Drawing No: P1320-2-0121-A3-Fig1-00A

 Sheet Size: A3
 Project No.: P1320-2

 Scale: As shown(A3)
 Drawn By: GD

 Date: 08/01/2021
 Checked By: MG